
eniqmes bənistnos-tləs nod-4-b ans əbi<mark>d bird hid</mark>. picnic tables and seating, BBQ, access friendly toilets, boat including the protected Hooded Plover. Facilities include water for most of the year and is home to 95 species of birds,



entrance to Lake Ewlyamartup. 17kms to Langawiera Road and the Katanning-Nyabing Road and travel entrance turn right back onto the Directions: From the Saleyard

watch the 'truckers' and sheep dogs unload the sheep on This is the largest undercover sheep



grounds. For tours and information Call (08) 9821 2214. function centre, chapel, BBQ and museum across the 6ha the Katanning Baptist Church and has accommodation, well-to-do families. It is currently owned and operated by

> family, it later became a private Built in 1902 as a home for the Piesse

head to Brownie Street.



orchard and vineyards. This area was once 180 acres of Ruins are on your right. Directions: Continue along Warren Rd.

#### STOP 7 - PIESSE WINERY RUINS

between 1973 and 1979. The mosque was opened in 1981. the Christmas and Cocos Islands morf emes gninneted ni ytinummos

The majority of the Muslim your way to Lot 18 Warren Road.

## Directions: From Piesse Park make STOP 6 - MOSQUE

pathways that lead you around the lake for an easy and nature-based playground and dog exercise area. There are home to a new amphitheatre stage, botanic garden, wonders. The historic spot is a vibrant community space;

visitors and locals with nature's area has been created to reconnect This environmental conservation

and Piesse Park. Street. Turn left into Frederick Street Directions: Continue along Clive

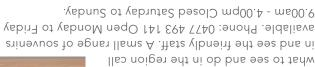
## STOP 5 - PIESSE PARK

drive out to Pingrup to see the spectacular Grain Silo mural. Chris Mixon, Darren Hutchens and Mel McVee. You can also murals by prominent Western Australian artists Brenton See, boxes and walls in the town centre were transformed with of Western Power electrical transformer

series a bas gainneted and a series In November 2017 the PUBLIC Silo Trail

> CRC & Visitors Centre. brochure from the Katanning Hub Directions: Collect an Art Trail

### STOP 4 - FORM SILO TRAIL



For maps, brochures and advice on Premier Mill to 42 Austral Terrace. Directions: Walk 2 doors up from the

# **VISITORS CENTRE** STOP 3 - KATANNING HUB CRC &

retained and lovingly restored. opened in the late 1890s by Frederick Piesse has been of the flour milling equipment installed when the building boutique accommodation at the Premier Mill Hotel. Much

ncorporating a Dome Café along with been restored to its former glory The historic Roller Flour Mill has

Austral Terrace. Parking is on the left. otno tdgir nrut bas ertres awot otni Directions: Continue on Clive Street

# STOP 2 - PREMIER MILL & HOTEL

nationalities you can go to the Shire of Katanning webpage. diverse nationalities living in town. For a full list of flags & Lions Park in 2016. The poles proudly display some of the The 20 flag poles and flags were unfurled at the Katanning

### Fly Your Flag

play area, skate park, picnic area and landscaped gardens.


equipment, aerial walkway, children's velq traig sinosi bədəidrufər eti dtiw together, has something for everyone designed to bring the community The much-loved All Ages Playground,

All Ages Playground

facility, Public Toilets and BBQ facilities all on your right. Street. Playground, Information Bay, Changing Places Directions: Turn of the Great Southern Highway into Clive

# **YAB NOITAMROHUI & SDAJF** STOP 1 - ALL AGES PLAYGROUND,





# STOP 10 - LAKE EWLYAMARTUP

Café open for meals Tuesd<mark>ay evenings.</mark> Tuesday afternoon. For tours call 0417 969 371. Onsite annually. Sales are held every Wed<mark>nesday and</mark> you can hemisphere and is capable of trading 1.5 gnibers aniling complex in the southern

Directions: Turn back onto Clive Street



boarding school for young ladies from

Directions: Return to Clive Street and

STOP 8 - KOBEELYA

the Paris Exhibition in 1900. Piesse's 'Great Southern Wines' received gold medals at the Distillery Tower was added in 1910. The shiraz from The Winery was built in 1897 by the Piesse Family and

# **DRIVE TRAIL IN KATANNING**

This drive trail gives you a taste the history, culture and industry of Katanning. With a population of 4000 people this inland town is one of the most multicultural regional towns in Australia.

Long before European settlement the area was called KAAT-NYINY, a local Noongar word meaning the head sits here. It was also the junction of three different Aboriginal tribal groups whose boundaries merged at the Kaatanup Springs, an important trading place.

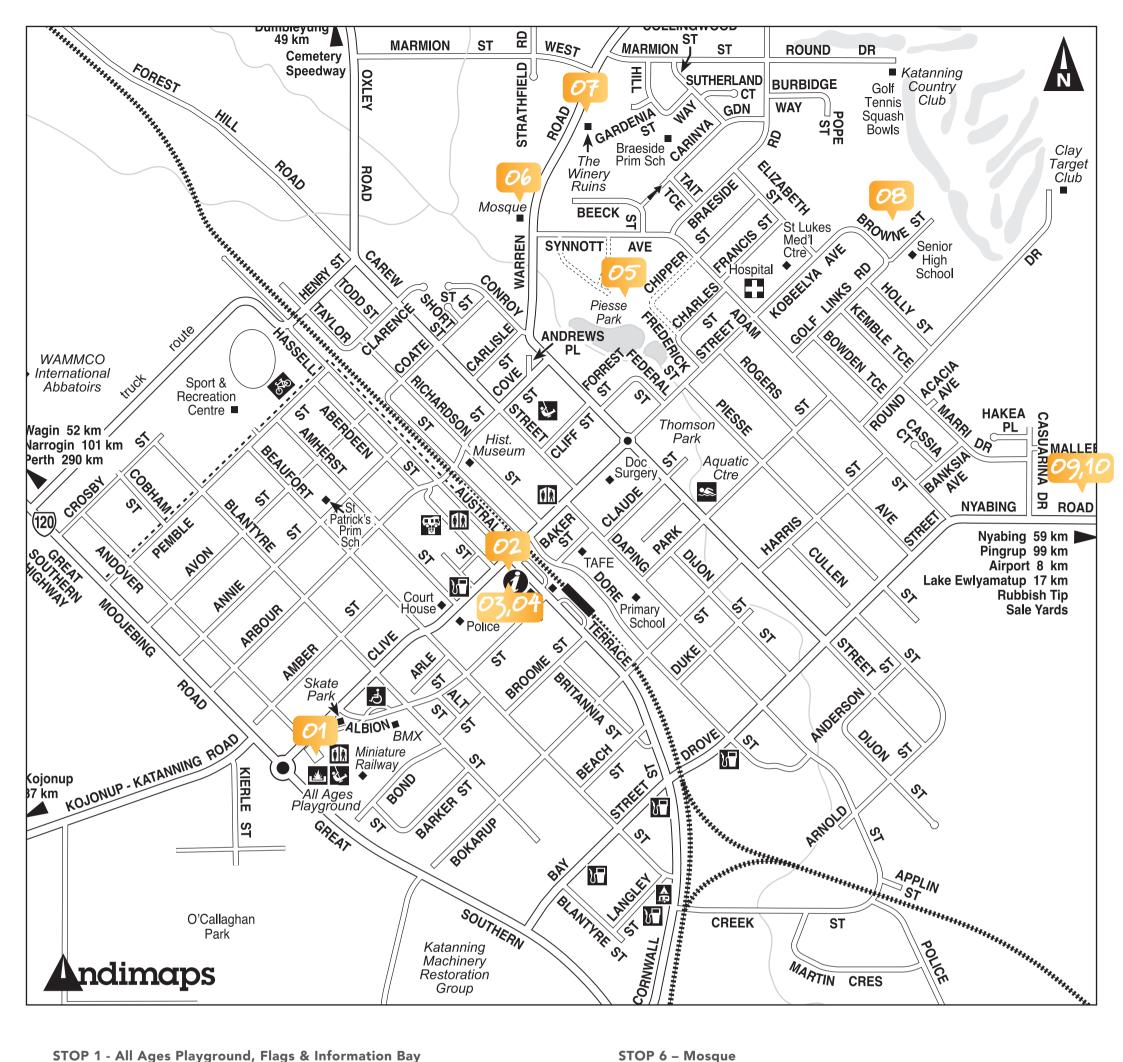
Katanning's primary industries are sheep trading, meat processing, health, education, agribusiness, transport, construction and retail. It is a major service centre for many surrounding towns and a meeting place for business and leisure.

The town is RV friendly with a 48-hour stop on Aberdeen Street, free RV dump point and potable water.

Locations are listed on Google Maps.

www.visitkatanning.com.au





STOP 1 - All Ages Playground, Flags & Information Bay

Entry off Clive Street

STOP 2 - Premier Mill & Hotel

Corner of Clive Street and Austral Terrace

STOP 3 - Katanning Hub CRC & Visitors Centre

42 Austral Terrace

**STOP 4 – FORM Silo Trail** 

Various locations. Collect map from Katanning Hub CRC & Visitors Centre

**STOP 5 - Piesse Park** 

19 Charles Street

STOP 6 - Mosque

Lot 18 Warren Road

**STOP 7 - Piesse Winery Ruins** 

Warren Road

STOP 8 - Kobeelya

Brownie Street

**STOP 9 - Regional Sheep Saleyards** 

Katanning-Nyabing Road

STOP 10 - Lake Ewlyamartup

Katanning-Nyabing Road

