

'Together, We're Building Katanning's Future'

## MINUTES OF A ORDINARY COUNCIL MEETING

**Dear Council Member** 

Minutes of the Ordinary Council Meeting of the Shire of Katanning held on Tuesday 31 October 2017, in the Shire of Katanning Council Chambers, 14 Austral Terrace, Katanning, commencing at 6:00pm.

#### **DISCLAIMER**

The Council of the Shire of Katanning hereby advises that before taking any action on an application or a decision of the Council, any applicant or members of the public should wait for written advice from the Council.

PRESIDING MEMBER	DATE SIGNED	
LKESIDING MEMBEK	DATE SIGNED	



## **Table of Contents**

Item No.	Item Heading	Page
		No.
1	Declaration of Opening/Announcement of Visitors	3
2	Record of Attendance	3
3	Response to Previous Public Questions Taken on Notice	4
4	Disclosure of Financial/Impartiality Interest	4
5	Public Question/Statement Time	4
6	Applications for Leave of Absence	6
7	Petitions/Deputations/Presentations	6
8	Confirmation of Minutes of Previous Meetings	6
8.1	Ordinary Council Meeting – Tuesday 26 September 2017	6
8.2	Special Council Meeting –Thursday 12 October 2017	6
8.3	Special Council Meeting – Monday 23 October 2017	6
9	Announcements by Presiding Member Without Discussion	7
10	Reports of Committees and Officers	7
10.1	Executive Manager Infrastructure & Development Reports	8
10.1.1	Development Application – Dwelling Lot 808 Wake Road, Moojebing	8
10.1.2	Development Application – Oversize Outbuilding, Lot 31 (3858) Kojonup-Katanning	14
	Road	
10.1.3	Piesse Lake Structure Plan – Modified Document	20
10.1.4	Drainage Easement – Lot 500, Reserve 24612 – St John Ambulance Sub-Centre, Clive	23
40.2	Katanning	27
10.2	Executive Manager Finance & Administration Reports	27
10.2.1	Schedule of Accounts	27
10.2.2	Monthly Financial Reports	29
10.2.3	Katanning Arts and Craft Society Inc Request for Rates Reduction, 7 Dore Street	30
10.3	Katanning  Executive Manager, Projects and Community Building	32
10.3.1		32
10.3.1	Strategic Community Plan  Executive Manager, Property & Assets Penerts	38
10.4.1	Austral Terrace Landscape Concept Design	38
10.4.1	KSHCP – A Housing and Community Development Project For Community Growth	42
10.4.2	Master Plan	42
10.5	Chief Executive Officer's Reports	44
10.5.1	Old Katanning Hotel – License to Occupy	44
10.5.2	Council 2018 Meeting Dates	46
10.6	Advisory Committee Meeting Minutes	48
11	Elected Members Motions	48
12	New Business of an Urgent Nature	48
13	Confidential Item	48
14	Closure of Meeting	48

## 1. DECLARATION OF OPENING/ ANNOUNCEMENT OF VISTORS

The Presiding Member declared the meeting open at 6.00pm.

## 2. RECORD OF ATTENDANCE

**PRESENT** 

Presiding Member: Cr Liz Guidera - President

Members: Cr Danny McGrath

Cr Martin Van Koldenhoven

Cr Alep Mydie Cr Owen Boxall Cr Ernie Menghini Cr Kristy D'Aprile

Council Officers: Julian Murphy, Chief Executive Officer

Sam Davis, Executive Manager, Projects and Community Building

Andrus Budrikis, Executive Manager Property & Assets

Paul Webb, Executive Manager Infrastructure & Development

Libby French, Manager Finance

Taryn Human, Governance Executive Officer Sophie Justins, Community Relations Officer

Gallery: Matt Collis

William Collis

Media:

Apologies: Cr Serena Sandwell

Leave of Absence: Cr John Goodheart

## 3. RESPONSE TO PUBLIC QUESTIONS TAKEN ON NOTICE

Nil.

## 4. DISCLOSURE OF FINANCIAL/IMPARTIALITY INTERESTS

10.5.1	Cr Liz Guidera	Disclosure of Interest Affecting Impartiality
10.4.1	Cr Martin Van Koldenhoven	Disclosure of Proximity Interest
10.5.1	Cr Martin Van Koldenhoven	Disclosure of Proximity Interest
10.1.4	Cr Kristy D'Aprile	Disclosure of Proximity Interest

## 5. PUBLIC QUESTION/STATEMENT TIME

#### **Matt Collis Statement**

Councilors, we have now had the public consultation about the master plan you discussed at the last OCM, I think it was a good meeting and I hope that council was listening! I think that retaining the All Ages Playground in its current position is the best thing for this community in the present climate.

The Shire has made a great attempt to consult with the community on this project which is great, I applaud you for that but mistakes have been made and I hope that staff, consultants and this council will learn from those mistakes.

Yes, planning is important but I do believe that there is a real and present danger that the budget for this project will be subject to further cuts by the state government especially if little or no progress is made. It has taken over 12 months since the funding was announced to get to where we are now, and all we have are draft plans...

Do we need more consultants and plans or do we need to move these projects on?

With each part of the master plan there are certain aspects that could be actioned early. With the Welcome Zone, I think we could all agree the most important and pressing matter is the redevelopment of the All Ages Playground, if the master plan is accepted here tonight and the playground is not to be relocated could we not redevelop that area while more detailed plans are developed for the welcome zone.

With Piesse, a circular path could be built, lighting and signage provided and the whole southern shore could be developed to a stage.

With the Clive Street and Austral Terrace part of the project, Caravan parking etc. could be investigated and provided.

What I am suggesting is that the important parts of each area within the master plan that could be progresses early are identified and developed. It is not a case of spending the money for the sake of it but developing certain aspects while the budget is there. If the State government does not take back more of the budget in the coming year or years then the other aspects of the plan could be actioned. If, however they do, at least Katanning would have something to show for it.

We cannot be here in 12 or 18 months' time and be saying we've got a beautiful set of plans now we just now need to find a way to finance them. That would simply be inexcusable.

## **Julian Murphy Response**

In terms of plans we presented the master plan in September and again tonight and hopefully those issues have been resolved and Council will adopt the plan tonight.

In terms of the projects: the All Ages Playground – we have engaged a design consultant who has already held the first workshop with the stakeholder group and is already working on that. The design is being progressed on the basis that the All Ages Playground stays in its current site. We intend to go to tender for the construction sometime next year.

Austral Terrace – there is a proposal being considered by Council tonight to approve the scheme for landscaping and underground power between Clive and Albion Street.

The design of parking and RV rest areas for Austral Terrace can be done using in-house expertise and some elements of external engineering: this project will progress fairly quickly.

The landscaping in front of the Dome we are hoping will be done before they open sometime March/April next year.

The area outside the Shire office in Austral Terrace will be upgraded in conjunction with the construction of the new administration building (in the next 12 months).

The other parts of the project, the Piesse Lake subdivision again a consultant is busy working on that. The design has been progressed, there has been some engineering done on that design and we waiting for results on planning and engineering input. The subdivision design has to go through a statutory approval progress with the WA Planning Commission.

With the area around the lake there has been some working group meetings with Landcare. The lake surrounds upgrade will come down to basic design elements, material choice and then progress from there.

In terms of the Bowling Club there has been a number of designs and concepts put to the Bowling Club. From my understanding they are still finalizing their choice of how they want to approach it. We are still working with them in getting some advanced design briefs done for Tender, so if they get their CSRFF grant approval in the new year we will be able to assist them to go out with a design and construct Tender.

In terms of plans the overall strategic plan is the Master Plan and from that we will be able to develop designs and go to the market with those.

## Liz Guidera Response

We are listening and we certainly haven't got it perfectly right as we all know. But I think this Council is continually improving and we look to continuing to improve in our consultation and into our projects; we have good Councillors that are listening to what the community is saying. The playground is the highest priority project for this community and that we are looking for the delivery in the shortest amount of time that we can and councilors are reflecting that at every meeting.

## 6. APPLICATIONS FOR LEAVE OF ABSENCE

Nil.

## 7. PETITIONS/DEPUTATIONS/PRESENTATIONS

Nil.

## 8. CONFIRMATION OF MINUTES OF PREVIOUS MEETING

Items 8.1 – 8.3 adopted by resolution (en-bloc)

## 8.1 <u>Ordinary Council Meeting – 26 September 2017</u> (SEE ATTACHED MINUTES)

MOVED: CR DANNY MCGRATH SECONDED: CR MARTIN VAN KOLDENHOVEN

OC144/17 That the minutes of the Ordinary Council Meeting held on Tuesday 26 September 2017 be confirmed as a true record of proceedings.

Voting Requirement: Simple Majority

CARRIED: 7/0

## 8.2 Special Council Meeting – 12 October 2017 (SEE ATTACHED MINUTES)

MOVED: CR DANNY MCGRATH SECONDED: CR MARTIN VAN KOLDENHOVEN

OC145/17 That the minutes of the Special Council Meeting held on Thursday 12 October 2017 be confirmed as a true record of proceedings.

Voting Requirement: Simple Majority

CARRIED: 7/0

# 8.3 Special Council Meeting – 23 October 2017 (SEE ATTACHED MINUTES)

MOVED: CR DANNY MCGRATH SECONDED: CR MARTIN VAN HOLDENKOVEN

OC146/17 That the minutes of the Special Council Meeting held on Monday 23 October 2017 be confirmed as a true record of proceedings.

Voting Requirement: Simple Majority

CARRIED: 7/0

#### 9. ANNOUNCEMENTS BY PRESIDING MEMBER WITHOUT DISCUSSION

We acknowledge the traditional owners of this land the Noongar goreng people and pay respect to their elders past and present

7

Welcome everyone – a special welcome to new councillors Kristy D'Aprile and Ernie Menghini, and returning councillors Danny McGrath, Owen Boxall and Alep Mydie, Our Councillors represent a broad and diverse range of people. We have a great team of Councillors going forward along with our Executive and staff team we have an opportunity to really make a difference in our community.

I look forward to working with all of our Councillors as we represent the best interests of our community and strive to make the Shire of Katanning a vibrant place that our residents are proud to call home.

Again we take this opportunity to sincerely thank and recognise Richard Kowald and Craig McKinley for their service and dedication to the Shire of Katanning for 12 and 4 years respectively

Tonight we also acknowledge the passing of Ross Anderson former President of the Shire of Katanning –Ross was President from 1974 to 1985 and was made a Freeman of the shire in 1985. He served as a councillor from 1961 to 1984 – not a record that is likely to be surpassed – we acknowledge the service and dedication to the Shire of Katanning. Ross passed away on Saturday we express our sincere condolences to his family.

Congratulations to Lesley Balinski for her award of Regional Senior of the year very well deserved – Lesley is a wonderful contributor to our community.

Our swimming pool is open tomorrow!

## 10. REPORTS OF COMMITTEES AND OFFICERS

## 10.1 EXECUTIVE MANAGER INFRASTRUCTURE & DEVELOPMENT REPORTS

## 10.1.1 <u>Development Application – Dwelling Lot 808 Wake Road, Moojebing</u> (ATTACHMENT)

**File Ref:** A3473 201718018 PA/17/1139 DA Ref 4C

**Reporting Officer:** Delma Baesjou, Consultant Planner

**Date Report Prepared:** 18 October 2017

#### Issue:

To consider an application for a Dwelling (House) at Lot 808 Wake Road, Moojebing.

## Body/Background:

A development application was received on 28 September 2017. The plans show a 15m x 8m two bedroom new Transportable Dwelling. The structure is steel framed with fibre cement cladding and colorbond custom orb roofing. The main wall colour is 'surf mist' and the feature wall is 'shale grey'. The roof is 'deep ocean' [dark blue].

The proposed Dwelling is to be setback 27.7m from the front boundary, 21m and 47m from the side boundaries and approximately 215m from the rear (southern) boundary.

The subject land is zoned Rural under Town Planning Scheme No. 4 (TPS4).

Notwithstanding 'Single House' is listed as 'P' permitted in the Rural zone, this proposal does not satisfy the 50m minimum front setback standard set out in both TPS4 and Draft Local Planning Scheme 5 (LPS5). Accordingly this Development proposal requires determination by the Council.

Lot 808 is 2.185ha and has frontage to Wake Road along the full length of the northern boundary.

Adjoining lots are zoned Rural and are used for Rural Living.

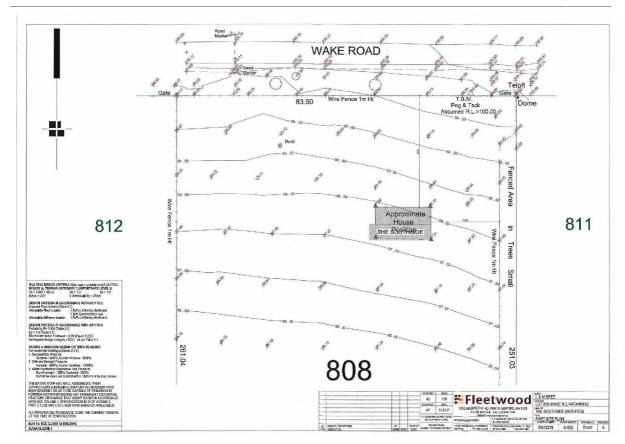


Aerial image of Lot 808 Wake Road, Moojebing - Bush Fire Prone designation

### **Officers Comment:**

The subject land is considered to be of sufficient size to accommodate the proposed development. The dwelling is consistent with other nearby development and compatible with land uses in this area. It is considered the appearance, size and bulk will have no significant impact on adjoining land.

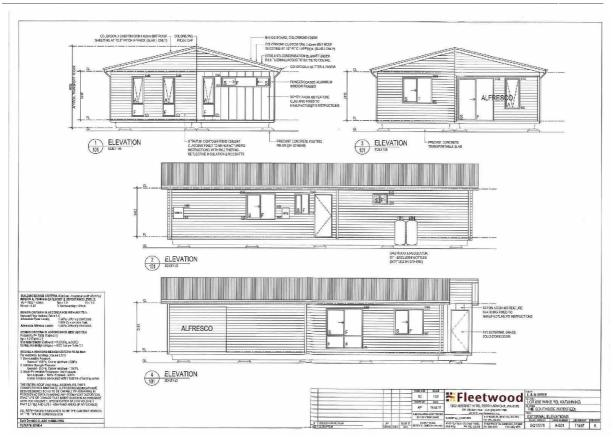
The proposal is considered to meet the Scheme Objectives and for the Rural zone set out in both TPS4 and the draft Local Planning Scheme 5 (LPS5). Planning Approval is recommended, subject to conditions.



**Site Plan** 



**Floor Plan** 



**Elevations** 

## **Statutory Environment:**

Shire of Katanning Town Planning Scheme No. 4
The Planning and Development (Local Planning Schemes) Regulations 2015

The application was assessed, based on the requirements set out in TPS4 and, the Planning and Development (Local Planning Schemes) Regulations 2015.

The following summary compares the minimum and proposed setbacks for this development, based on the relevant site requirements as set out in TPS4 and draft LPS5

Minimum Se	linimum Setbacks - Proposed Dwelling, Lot 808 Wake Road, Moojebing		
Boundary	Required Setback Proposed Setback	Proposed Setback	Comment/
Boulldary	Required Setback	Proposed Setback	Assessment
Front	50m	27.7m	variation sought
Side	15m	East - approx. 21m	Compliant
	West - approx.		Compliant
Rear	15m	approx. 215m	Compliant

Clause 7.2 of TPS4 provides Council with discretion to modify development standards, including setbacks, if it is satisfied the development is orderly and proper, and will not have adverse effects.

## More Particularly:

if a development the subject of an application for planning approval does not comply with a standard prescribed by the Scheme with respect to minimum lot sizes, building height, setbacks, site coverage, car parking, landscaping and related matters, the Council may, notwithstanding that non-compliance, approve the application unconditionally or subject to such conditions as the Council thinks fit. The power conferred by this clause may only be exercised if the Council is satisfied that:

- a) approval of the proposed development would be consistent with the orderly and proper planning of the locality and the preservation of the amenities of the locality;
- b) the non-compliance will not have any adverse effect upon the occupiers or users of the development or the inhabitants of the locality or upon the likely future development of the locality.

A reduced front setback for this dwelling allows for easier access to services (power, telecommunications and the local road network) and is in line with other Rural Living developments in Moojebing Heights. It also provides greater separation from the vegetated Conservation Reserve and creek to the south of the subject land.

Portion of the subject land is within a designated Bush Fire Prone Area (BFPA) as identified by the Fire and Emergency Services Commissioner (Designation Dates: 1/6/2017 since 8/12/15). The proposed development is wholly outside the pink BFPA so there is no requirement for a BAL Assessment and an 'Exemption' from the requirements of SPP 3.7 and the deemed provisions is considered to apply in this case. Furthermore, the development is required to address the Fire Management Strategies set out in the 2008 Fire Management Plan, including provision of water for firefighting purposes, fire breaks and maintenance of Hazard Separation/low fuel Zone.

### **Policy Implications:**

Nil.

### **Financial Implications:**

The applicants have paid the \$531.05 Planning Application Fee, as set out in Council's Schedule of Fees and Charges.

## **Strategic Implications:**

This item assists the Council to deliver on several of its strategic objectives as follows:

## Shire of Katanning Community Strategic Plan 2013 – 2023

Environment & Land Use – Land Use Development:

Flexible Land Use Planning [CBP Ref. P8.5.2]

Development & Leadership - Governance:

Legal & Ethical Compliance [CBP Ref. P10.5.3]

The proposal is also considered to be consistent with the Katanning Super Town Growth and Implementation Plan.

## Officer's Recommendation/Council Motion:

MOVED: CR OWEN BOXALL SECONDED: CR DANNY MCGRATH

OC147/17 That Council grants Development Approval for Lot 808 Wake Road, Moojebing for the purpose of dwelling, subject to the following conditions:

- Development to be generally in accordance with the approved plans.
- 2) Provision of a potable water supply having a capacity of not less than 135kl.
- 3) Implementation relevant measures required under the Moojebing Fire Management Plan, including of Property Owner's Responsibilities and provision of a static water supply of a minimum of 10,000L for firefighting, establishment and maintenance of the strategic fire break and low fuel zones.
- 4) Verification that the Dwelling satisfies Australian Standard AS 3959 1991 "Construction of Buildings in Bush Fire Prone Areas".

#### **Advice Notes**

- Stormwater runoff from the new structure to be adequately controlled on-site. Any
  connection to the district drainage system to be to the satisfaction of the Director
  of Engineering Services, in accordance with Engineering requirements and design
  guidelines.
- II. Construction and siting of any proposed crossover requires prior approval and is to be in accordance with Shire of Katanning specifications and requirements.
- III. Wastewater is to be managed by way of an approved on-site disposal system.
- IV. This Development Approval does not constitute a Building Permit.
- V. Future development/works to comply with the Building Code of Australia and relevant statues.

Voting Requirement: Simple Majority

CARRIED: 7/0

Cr Owen Boxall spoke for the motion.

## 10.1.2 <u>Development Application – Oversize Outbuilding, Lot 31 (3858) Kojonup-</u> Katanning Road

**File Ref:** A617. 201718014 PA/17/11398 3Z

**Reporting Officer:** Delma Baesjou, Consultant Planner

**Date Report Prepared:** 29 September 2017

#### Issue:

To consider an application for an oversize Outbuilding at Lot 31 (3858) Kojonup-Katanning Road, Katanning.

## Body/Background:

A Development Application was received on 9 September 2017.

The proposal is for an 8m x 20m Outbuilding. The plans show a skillion roofed structure with side wall heights of 3m and 4.2m.

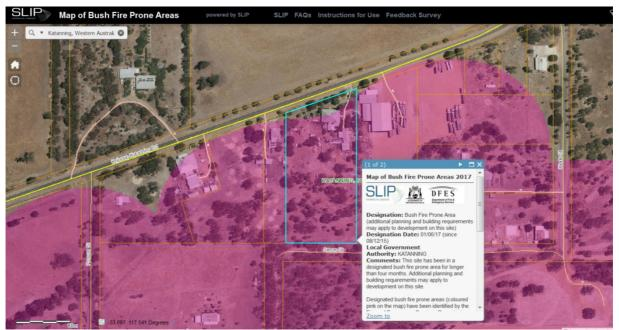
Lot 31 is 1.2135ha and has frontage to Kojonup-Katanning Road along the full length of the northern boundary.

Existing development on Lot 31 includes a single storey dwelling, Outbuildings and domestic garden/private open space. The combined floor area of the existing Outbuildings is approximately 140m<sup>2</sup>. The proposed 160m<sup>2</sup> Outbuilding will be in addition to the existing sheds and garage.

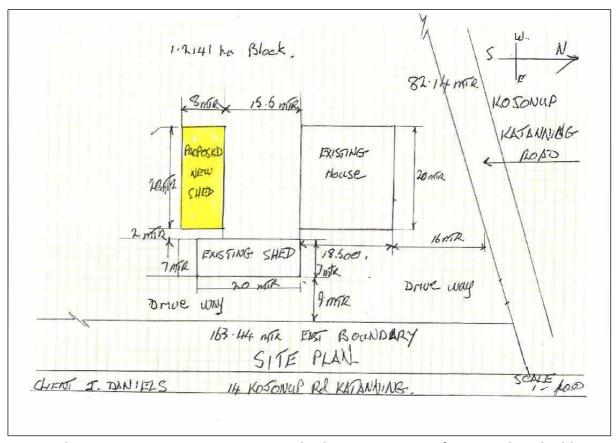
The applicant has provided a supporting letter advising the shed is to be used for the storage of his vintage vehicle collection.

The subject land is zoned Residential, with an R5 density coding under both the Shire of Katanning Town Planning Scheme No. 4 (TPS4) and Draft Local Planning Scheme 5 (LPS5).

'Single House' (and by association 'Outbuilding') is permitted (P) in the Residential zone, subject to compliance with the Residential Design Codes (R-Codes) and relevant Council Policy. The R-Codes allow for Outbuildings with a cumulative floor area of up to  $60m^2$  and this increases to  $100m^2$  under TPS4 Local Planning Policy 1 No.1– Outbuildings (SoK Policy 1) In this case, and in accordance with the 2015 Planning Regulations, Schedule 2, Part 7, Clause 61(1) (d), Development Approval is required because the proposal does not satisfy the deemed-to-comply requirements of the R-Codes or SoK Policy 1.



Aerial image of Lot 31 (3858) Kojonup-Katanning Road - DFES advice 'site designated as Bush Fire Prone'



Site Plan, Lot 31 Kojonup-Katanning Road - showing position of proposed Outbuilding

#### Officers Comment:

Lot 31 is 1.2135ha. The subject land is considered to be of sufficient size to accommodate the proposed development.

The application was assessed against the requirements set out in Clauses 6.1.1, 6.1.2 and 6.1.3 of TPS4, the R-Codes, the P&D Regs 2015 and SoK Policy 1.

The relevant requirements and assessments are summarised as follows:

## Objectives

- (a) to retain the single house as the predominant form of residential development in the town.
- (b) to provide for lifestyle choice in and around the town with a range of residential densities.
- (c) to allow for the establishment of non-residential uses subject to local amenities not being adversely affected.
- (d) to achieve a high standard of residential development.

## Site and Development Requirements

The following Table shows the required and proposed setbacks for this development based on the nominated dimensions of the Outbuilding.

Minimum Setbacks - Propos	Minimum Setbacks - Proposed Outbuilding, Lot 31 Kojonup-Katanning Road		
Boundary	Required Setback	Proposed Setback	Comment/ Assessment
Primary Street	12m	46m	Compliant
Side - (height >4m, length <9m)	1.0m	18m	Compliant
Rear/Secondary Street	6m	>95m	Compliant

### **R-Codes**

Design Principle (P) and Deemed-to-comply (C) reference and Officer assessment/comment:

- 5.1.2 Front setback (C2.1) min 6m
- 5.1.3 Lot boundary setback (C3.2 ii) Compliant
- 5.1.6 Building Height (C6) up to 3.6m (plus 20%) in accordance with part 11 of the adopted Planning Policy No 1.
- 5.2.5 Sight Lines (C5) unobstructed at crossover.
- 5.4.2 Solar Access [Overshadowing] (C2.1) Compliant: single storey development is setback in excess of 35m from northern boundary of neighbouring property.

Given the location, style and height of the proposed shed and the nature of nearby land uses and development it is considered the appearance, size and bulk of the proposed Outbuilding is in keeping with the character of this area and will have no significant impact on adjoining land.

The proposal is considered to meet the Scheme Objectives and for the Residential zone set out in both TPS4 and the draft Local Planning Scheme 5. Development Approval is recommended, subject to conditions.

## **Statutory Environment:**

Shire of Katanning Town Planning Scheme No. 4 (TPS4)

The Planning and Development (Local Planning Schemes) Regulations 2015 (P&D Regs 2015) The Residential Design Codes (R Codes)

The subject land is not of historical cultural significance. The site is not recorded in the State Register of Heritage Places, the Municipal Inventory or other Heritage lists. It is not listed as a Registered Aboriginal Site or Survey Area, based on a recent search using the DoPLH online Aboriginal Heritage Inquiry System.

Portion of Lot 31 is within the Flood Area identified on Figure 13 E of the 2014 Katanning Flood Assessment prepared by Opus International. By extrapolating the anticipated 1:100 flood level, based on the 2m intervals and mapping contained in the Flood Assessment, it is estimated the flood edge in the vicinity is estimated to be 307m AHD. It would appear that the Natural Ground Level at the site of the proposed Outbuilding is more than 308m AHD and that the development will achieve the 500mm clearance from known flood level, as required by part 3(a) in Table 8 of draft LPS5. Never-the-less, it is recommended that Development Approval be conditional upon a Finished Floor Level (FFL) of not less than 307.5m AHD.



Extract from Figure 13E Katanning Flood Assessment Opus 2014 showing 'Extent of Flood Area –Flood Level Contours at 2m intervals'

At the time of assessment, a significant portion of the subject land was within a designated Bush Fire Prone Area as identified by the Fire and Emergency Services Commissioner. In its Planning Bulletin 111/2016 the WAPC states:

Exemptions from the requirements of SPP 3.7 and the deemed provisions should be applied pragmatically by the decision maker. If the proposal does not result in intensification or an increase of residents ... then there may not be any practicable reason to require a BAL Assessment. The deemed provisions exempt renovations, extensions ... and incidental uses (including outbuildings, verandas, carports, patios and storage sheds). ... Where the proposal is exempt under the deemed provisions or local planning scheme and does not:

result in the intensification of development (or land use);

- result in an increase of residents or employees;
- involve the occupation of employees on site for any considerable amount of time; or
- result in an increase to the bushfire threat;
   the proposal may also be exempt from the provisions of SPP 3.7.

In this case, the proposed Outbuilding satisfies the criteria and is more than 6m from the existing dwelling, accordingly an exemption from Part 10A of the P&D Regs 2015 is considered to apply.

## **Policy Implications:**

The Shire of Katanning Town Planning Scheme No. 4 Local Planning Policy No.1 - Outbuildings (SoK Policy 1) provides for Outbuildings in the Residential zone up to 3.6m in wall height and a maximum cumulative total floor area of  $100\text{m}^2$ . Criterion 11) gives latitude to approve proposals that exceed the above standards by up to 20% on the basis of adjoining landowners support and no adverse visual impact on the amenity of the locality. Applications that do not meet the policy criteria shall be referred to the Council for its determination.

The height of the proposed walls is within the scope of SoK Policy 1. The proposed side and rear setbacks are in excess of the minima required under the RCodes and SoK Policy 1.

The proposed cumulative floor area of 300m<sup>2</sup> is greater than the 100m<sup>2</sup> provided for by the Policy, even allowing for a 20% variation.

The proposed Outbuilding will be well screened by the existing buildings and is readily accommodated on the subject land. Given the nature and characteristics of the surrounding development, the precedent set by existing Outbuildings, and the size of the lot, this proposal for an oversize Outbuilding is considered acceptable when assessed against TPS4, the R-Codes and SoK Policy 1.

## **Financial Implications:**

The applicant has paid the \$147 Planning Application Fee, as set out in Council's Schedule of Fees and Charges. Receipt Number 235340, 12/09/17

### **Strategic Implications:**

This item assists the Council to deliver on several of its strategic objectives as follows:

Shire of Katanning Community Strategic Plan 2013 - 2023

Environment & Land Use – Land Use Development:

• Flexible Land Use Planning [CBP Ref. P8.5.2]

Development & Leadership - Governance:

• Legal & Ethical Compliance [CBP Ref. P10.5.3]

## Officer's Recommendation/Council Motion:

MOVED: CR MARTIN VAN KOLDENHOVEN SECONDED: CR DANNY MCGRATH

OC148/17 That Council grants Development Approval for Lot 31 (3858) Kojonup-Katanning Road for the purpose of Outbuilding, subject to the following conditions:

- 1) Development is to be generally in accordance with approved plans.
- 2) The Finished Floor Level of the building to be not less than 307.5m AHD

#### **Advice Notes**

- I. All stormwater runoff from the new structure to be adequately controlled on-site. Any connection to the district drainage system is to be to the satisfaction of the Executive Manager of Infrastructure & Development.
- II. Any alterations or upgrading of the crossover to be in accordance with Main Roads WA and Shire of Katanning specifications and requirements.
- III. Maintenance of the crossover is the responsibility of the developer.
- IV. This Development Approval does not constitute a Building Permit.
- V. Future use and development is to comply with the Building Code of Australia.

**Voting Requirement:** Simple Majority

CARRIED: 7/0

Cr Danny McGrath spoke for the motion.

## 10.1.3 <u>Piesse Lake Structure Plan – Modified Document</u>

(ATTACHMENT)

File Ref: CP.PL.5

**Reporting Officer:** Delma Baesjou, Consultant Planner

**Date Report Prepared:** 19 October 2017

#### Issue:

To receive the modified Piesse Lake Structure Plan SPN/2031.

The Piesse Lake Structure Plan has been prepared to provide guidance on the future development of this key medium density residential site. The focus is on land uses to support the ongoing development of the Lake and surrounds which are recognised as the Shire of Katanning's premier passive open space destination.

The Piesse Lake Structure Plan document comprises:

Part 1 - Implementation

Part 2 – Explanatory Section

Figure 1.1 - Structure Plan

Figure 2.1 – Context

Figure 2.2 – Town Planning Scheme 4

Figure 3.1 – Site Conditions and Constraints

## (and) 5 Technical Appendices:

- 1. Structure Planning Environmental Investigations, Talis 2014
- Local Water Management Strategy Version C, Document 1409018-REP-001, Shawmac Pty Ltd June 2017
- 3. Bushfire Hazard Assessment Project No. 14129, Bushfire Prone Planning July 2014
- 4. Transport Assessment 1409018\TIA\Report Shawmac Pty Ltd November 2015
- 5. Servicing and Infrastructure Doc #: LI-KT-01, Shawmac Pty Ltd September 2014

The Piesse Lake Structure Plan (excluding the 607 pages of Appendices) is attached.

#### Body/Background:

The first draft of the Piesse Lake Structure Plan was prepared in 2015, based on the Literature Review, Stakeholder Consultation, Opportunities and Constraints Plan and the findings of the supporting Technical Documents. It was updated to accord with the Planning and Development (Local Planning Schemes) Regulations 2015 and the associated Structure Plan Framework.

The Piesse Lake Structure Plan - Version F was endorsed for advertising by the Council at its meeting held 24 May 2016 (Resolution OC52/16 Item 10.1.2 refers). The draft Structure Plan was advertised in accordance with the new Regulations and procedures. Notices were published in the local newspaper and on the Shire's website and displayed in the Administration Office. Landowners and public authorities were invited to view and comment on the Draft Plan. Copies of the documents and supporting Technical papers, Information Sheets and Submission Forms were available at the Administration Office and on-line. An information workshop was held on 21 June 2016. The formal, 28 day submission period closed on 15 July 2016. The Plan was re-referred to selected agencies, including the Department of Water and an 'extension', as provided for under Clause 20 sub-regulation (1) (c), was provided to allow additional time for agency referral and for the Shire to prepare its response.

The submissions were considered by the Council at its meeting held 25 Oct 2016. It was resolved to adopt the Piesse Lake Structure Plan, subject to six modifications (Resolution OC123/16 item 10.1.2 refers).

The Draft Structure Plan documents were forwarded to the DoP/WAPC in November 2016, as hard copies and through the eLodgement portal. Following several meetings and liaison with DoW and representatives from Land Insights, in March 2017 the DoP advised it required the Local Water Management Strategy – Appendix to be revised and endorsed by the DoW.

The revised LWMS (version C) was received from Shawmac in June and subsequently endorsed by DOW and forwarded to DoP on 13 June 2017.

On 29 August 2017 the Department of Planning Lands and Heritage (DoPLH) advised the WAPC required 13 modifications to the Piesse Lake Structure Plan. The changes are generally as requested/recommended by the Council and in response to agency comments. The modifications have been completed Land Insights and a current aerial image was sourced, georeferenced and formatted for the consultant. The modified documents were submitted to DPLH on 17 October 2017.

#### Officer's Comment:

Preparation of the Structure Plan meets statutory obligations and fulfils recommendations objectives set out within the Council's Local Planning Strategy (LPS) and the SuperTowns Growth and Implementation Plan.

## **Statutory Environment:**

Planning and Development Act 2005

Planning and Development (Local Planning Schemes) Regulations 2015, in particular Schedule 2, Part 4, Clauses 18, 19 and 20.

#### **Policy Implications:**

Nil.

## **Financial Implications:**

There will be outgoings associated with publishing final Structure Plan documents.

#### Strategic Implications:

# Shire of Katanning Strategic Plan 2013 – 2023, Corporate Business Plan 2013-2018 and Planning Strategy

Preparation of the Structure Plans is consistent with general and specific recommendations contained in the 2013 Local Planning Strategy and many of the Objectives/Tasks set out in the SuperTowns Growth and Implementation Plan. The Structure Plans assist the Council to deliver on several of its strategic objectives and key elements as follows:

Environment & Land Use – Land Use Development:

- Introduce urban expansion areas for residential and industrial development [CBP Ref. 08.5.1]
- Flexible Land Use Planning Facilitate Development and Encourage progressive consolidation and Redevelopment [CBP Ref. P8.5.2 and O8.5.1]
- Establish a minimal hierarchy of plans required to facilitate development.

Economic Development

- Locate an agrifood precinct that takes into account the location and linkages with WAMMCO [CBP Ref. P6.5.2 P6.5.10]
- Identify and compile sufficient land to accommodate new services and business opportunities [S6.5.6 O6.5.3]
- Promote R40 housing opportunities on land affording views of Piesse Park [CBP Ref. 08.5.1]

## Lifestyle

- Prepare Structure Plan for Piesse Park incorporating Open Space upgrades [CBP Ref. P8.5.5]
- Produce medium density housing around Piesse Park with 'urban living in the country' theme. [CBP Ref. O8.5.1

Development & Leadership - Governance:

Legal & Ethical Compliance [CBP Ref. P10.5.3]

## Officer's Recommendation/Council Motion:

MOVED: CR OWEN BOXALL SECONDED: CR DANNY MCGRATH

OC149/17 That Council receives and notes the modified Piesse Lake Structure Plan – version G SPN/2031.

**Voting Requirement:** Simple Majority

CARRIED: 7/0

Cr Owen Boxall spoke for the motion.

Cr Kristy D'Aprile disclosed proximity interest in item 10.1.4 as she owns the adjacent land and left the room at 6:14pm.

## 10.1.4 <u>Drainage Easement – Lot 500, Reserve 24612 – St John Ambulance Sub-Centre,</u> Clive St Katanning

File Ref: A3171

**Reporting Officer:** Delma Baesjou, Consultant Planner

**Date Report Prepared:** 19 October 2017

#### Issue:

To seek authority for the Shire President and Chief Executive Officer to affix the Common Seal of the Council to an Application for a Drainage Easement on portion of Lot 500, Reserve 24612 St John Ambulance Sub-Centre, Katanning.

## **Body/Background:**

At its meeting held 28 June 2016 the Council considered a report on the proposed refurbishment and extensions to the St John Ambulance Sub-Centre Lots 327 and 954, Reserve 24612 (66) Clive St, Katanning. It was noted that the adjoining Drainage Reserve, Lot 328 (61) Clive Street was used for informal access and parking.

In granting conditional planning consent (Development Approval) for the extension to the Sub-Centre the Council included the following advice notes:

- VI. Supplementary parking on the adjoining Reserve 7625 is subject to a change in Purpose to include 'Parking and Access' and 'Power to Lease and Licence'.
- VII. Amalgamation of Lots 327 and 954 will be required as the proposed works extend across the boundary.

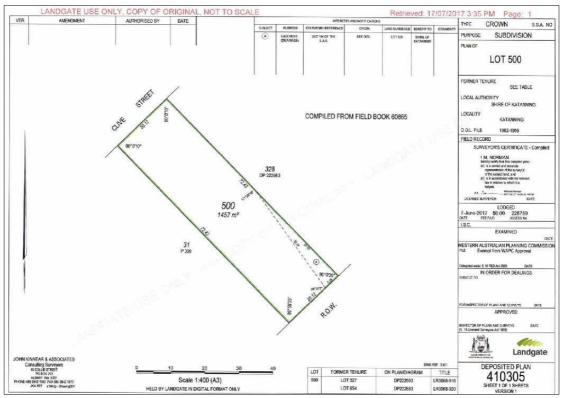


#### Officer's Comment:

A Building Permit was subsequently issued; the redevelopment and associated site works are nearing completion.

In December 2016 the then Department of Lands confirmed the change of purpose for Reserve 7625 to Access Drainage and Parking, with power to Lease (for up to 21 years). Reserve 7625 comprises Lots 328, 338 & 343 on DP 222683 and Lot 1022 on DP 80064 between Clive Street and Park Street.

Documentation was prepared for the Amalgamation of former Lots 327 & 954, creation of new Lot 500 on DP 410305 and establishment of Drainage Easement in favour of the Shire of Katanning. On 11 July, DPLH advised Deposited Plan 410305 was In Order for Dealings.



**Draft Deposited Plan** 

To complete the request for a Drainage Easement, the Execution document requires signing and affixing of the Shire of Katanning seal. Accordingly, a Resolution to this effect is required from Council.

FORM LAA-1060A

WESTERN AUSTRALIA LAND ADMINISTRATION ACT 1997 as amended TRANSFER OF LAND ACT 1893 as amended

#### SECTION 144 & 147 TENURE CODE ET

## **EASEMENT IN GROSS (E)**

SERVIENT TENEMENT (NOTE 1)	EXTENT	VOLUME	FOLIO
That part of Lot 500 on Deposited Plan 410305 as is shown as Easement A on Deposited Plan 410305	Whole	0000	000
LIMITATIONS, INTERESTS, ENCUMBRANCES and NOTIFICATIONS (NOTE 2)			
N1.1			
GRANTOR  State of Western Australia acting through the Minister for Lethe Land Administration Act 1997, care of Department of Plant	ands, a bo	dy corpora s and Heri	te under tage,
Level 2, 140 William Street, Perth, Western Australia 6000			
CONSIDERATION (NOTE 3)			
\$500 00 plus 10% GST.			
PURPOSE OF EASEMENT (NOTE 4)			
The drainage of water.			
GRANTEE/S (NOTE 5)	<u> </u>		
Shire of Katanning of PO Box 130 KATANNING WA 6317			

THE MINISTER FOR LANDS, ACTING IN THE NAME AND ON BEHALF OF THE GRANTOR, FOR THE ABOVE CONSIDERATION, BY THIS DEED HEREBY GRANTS TO THE GRANTEE THE RIGHTS HEREIN SET OUT OVER THE SERVIENT TENEMENT FOR THE PURPOSE(S) SPECIFIED ABOVE, SUBJECT TO:

- THE ENCUMBRANCES SHOWN HEREON,
   THE COVENANTS AND POWERS IMPLIED UNDER THE LAND ADMINISTRATION ACT 1997 AND THE TRANSFER OF LAND ACT 1893 AS AMENDED (UNLESS HEREBY NEGATED OR MODIFIED), AND
- 3 THE COVENANTS AND CONDITIONS CONTAINED HEREIN

**Extract** 

## from Easement document

## **Statutory Environment:**

Transfer of Land Act 1893 (as amended) Land Administration Act 1997 Local Government Act 1995 Planning and Development Act 2005

## **Policy Implications:**

There are no direct policy implications in relation to this item.

## **Financial Implications:**

Direct Costs associated with this process total \$1065.70 comprising: Easement \$500; GST \$50; Doc preparation Fee \$347; and Doc Registration Fee \$168.70.

## **Strategic Implications:**

Shire of Katanning Strategic Plan 2013 - 2023

**Development & Leadership** 

Governance

## Officer's Recommendation/Council Motion:

MOVED: CR DANNY MCGRATH SECONDED: CR OWEN BOXALL

## OC150/17 That Council:

- 1) Notes the change in purpose of Reserve 7625 to Access Drainage and Parking, with power to Lease; and
- 2) Grants authority to the President and Chief Executive Officer to affix the Common Seal of the Council to the Execution document for the proposed Easement "A" for the purpose of "the Drainage of Water" described as portion of Lot 500 on Deposited Plan 410305 in accordance with Sections 144 and 147 of the Land Administration Act 1997 and Part IV Division 3A of the Transfer of Land Act 1893 (as amended).

**Voting Requirement:** Simple Majority

CARRIED: 6/0

Cr Danny McGrath spoke for the motion. Cr Owen Boxall spoke for the motion.

Cr Kristy D'Aprile returned to the room at 6:16pm.

#### 10.2 EXECUTIVE MANAGER FINANCE & ADMINISTRATION REPORTS

## 10.2.1 <u>Schedule of Accounts</u>

(ATTACHMENTS)

File Ref: FM.FI.4

**Reporting Officer:** Libby French, Manager Finance

**Report Prepared:** 24 October 2017

## Body/Background:

This information is provided to Council on a monthly basis in accordance with provisions of the Local Government Act 1995 and Local Government (Financial Management) Regulations 1996. A Local Government is to develop procedures for the authorisation of, and payment of, accounts to ensure that there is effective security for, which money or other benefits may be obtained.

Below is a summary of the payments made for the financial year:

Month	Cheques 2017/18	EFT 2017/18	Total Payments 2017/18
July	2,094.85	828,945.82	831,040.67
August	2,811.70	1,842,145.53	1,844,957.23
September	11,566.95	889,759.90	901,326.85
October			0
November			0
December			0
January			0
February			0
March			0
April			0
May			0
June			0
Total	16,473.50	3,560,851.25	3,577,324.75

### Officer's Comment:

The schedule of accounts for the month of September 2017 are attached.

### **Statutory Environment:**

Local Government (Financial Management) Regulations 1996.

## **Policy Implications:**

There are no direct policy implications in relation to this item.

### **Financial Implications:**

Expenditure in accordance with the 2017/18 Annual Budget.

Strategic Implications: Shire of Katanning Strategic Plan 2013 – 2023

**Development and Leadership** 

Governance

Officer's Recommendation/Council Motion:

MOVED: CR DANNY MCGRATH SECONDED: CR OWEN BOXALL

OC151/17 That Council endorses the Schedule of Accounts as presented, being

cheques 41963-41967 totalling \$11,566.95 and direct payments totalling

\$889,759.90 authorised and paid in September 2017.

Voting Requirement: Simple Majority.

CARRIED: 7/0

Cr Danny McGrath spoke for the motion.

## 10.2.2 <u>Monthly Financial Reports</u>

(ATTACHMENTS)

File Ref: FM.FI.4

**Reporting Officer:** Libby French, Manager Finance

**Report Prepared:** 24 October 2017

## Body/Background:

The Local Government (Financial Management) Regulation 34 states that a local government must prepare a statement of financial activity reporting on the sources and applications of funds, as set out in the annual budget for the month.

Variances between budgeted and actual expenditure including the required Material Variances (10% with a minimum value of \$10,000) are included in the variance report.

### Officer's Comment:

A variance report is included with the monthly financial statements.

## **Statutory Environment:**

Local Government (Financial Management) Regulations 1996.

## **Policy Implications:**

There are no direct policy implications in relation to this item.

## **Financial Implications:**

Monthly Statement of Financial Activity.

### **Strategic Implications:**

Shire of Katanning Strategic Plan 2013 – 2023

Development and Leadership

Governance

## Officer's Recommendation/Council Motion:

MOVED: CR MARTIN VAN KOLDENHOVEN SECONDED: CR DANNY MCGRATH

OC152/17 That Council adopts the Statement of Financial Activity for the month

ending 31 August 2017, as presented.

Voting Requirement: Simple Majority.

CARRIED: 7/0

## 10.2.3 <u>Katanning Arts and Craft Society Inc. - Request for Rates Reduction, 7 Dore</u> Street Katanning

File Ref: A884

**Reporting Officer:** Libby French, Manager Finance

**Date Report Prepared:** 24 October 2017

#### Issue:

To consider a request from the Katanning Arts and Crafts Society Inc (KACSI) for a reduction in the rates for the property at 7 Dore Street, Katanning.

## **Body/Background:**

The Katanning Arts and Crafts Society Inc is the freehold owner of the property located at the corner of Dore and Baker Streets being 7 Dore Street, Katanning.

KACSI has, up to 2015, paid the amount due on each year's rates assessment notice by the due date and thus have accessed relevant annual discount for prompt payment. In 2016 the group wrote to Council seeking a reduction in their rates. They advised at that time that, while in past years, members raised funds through the sale of art and craft items at an annual open day each November, difficulties associated with the aging of their membership saw the discontinuation of the open day. As a consequence, the financial capacity of KACSI was significantly reduced and the group approached Council seeking a rate reduction.

Council considered the matter at its meeting held on 27 September 2016 and determined the following:

#### OC113/16 That Council:

- 1) Acknowledges the valued contribution the activities of the Katanning Arts and Craft Society Inc makes to the social cohesion of the Katanning Community in particular for seniors;
- 2) Declines the request from the Katanning Arts and Craft Society Inc to waive or provide an ongoing concession of the rates payable on the property at 7 Dore Street, Katanning (A884) in regard to the 2016/17 and future years;
- 3) Provides a one-off donation of \$300.00 to the Katanning Arts and Craft Society Inc.

KASCI has again contacted the Council requesting that it again considers making a similar donation to that in 2016.

## Officer's Comment:

The collection of rates from rateable land is an integral part of the resourcing of Local Government activity for the benefit of the community. It is therefore important that all owners of rateable land do make a contribution through the payment of rates.

The *Local Government Act 1995 sec 6.47* provides Council the option to resolve to waive a rate or service charge or resolve to grant other concessions in relation to a rate or service charge.

Previously, it was Council's preference to make a donation rather than grant a concession or waive a rate amount. The provision of a donation prevents the creation of an unwanted precedent and does not imply any ongoing commitment.

## **Statutory Environment:**

Section 6.47 of the Local Government Act states:

 Subject to the rates and charges (rebates and deferments) act, a Local Government may, when imposing a rate or service charge or at a later date resolve to waive a rate or service charge or resolve to grant other concessions in relation to a rate or service charge.

## **Policy Implications:**

Nil.

## **Financial Implications:**

The rates raised against assessment A884 for the 2017/18 rating year are \$968.33. Should Council determine to donate the requested \$300, the amount can be covered by the Councillor Donations provision in the 2017/18 budget.

## **Strategic Implications:**

Any decision by Council to provide an exemption or ongoing waiving or concession on rates may create a precedent.

## Officer's Recommendation/Council Motion:

MOVED: CR MARTIN VAN KOLDENHOVEN SECONDED: CR OWEN BOXALL

#### OC153/17 That Council:

- 1) Acknowledges the valued contribution the activities of the Katanning Arts and Craft Society Inc makes to the social cohesion of the Katanning Community in particular for seniors; and
- 2) Makes a donation of \$300 to the Katanning Arts and Craft Society Inc for the 2017/18 financial year.

**Voting Requirement:** Simple Majority

CARRIED: 7/0

Cr Martin Van Koldenhoven spoke for the motion.

## 10.3 EXECUTIVE MANAGER, PROJECTS AND COMMUNITY BUILDING REPORTS

## 10.3.1 <u>Strategic Community Plan</u>

(ATTACHMENT)

**Reporting Officer:** Denise Gallanagh-Wood & Community Development &

Projects' Coordinator

File Ref: CM.PL.2.

**Date Report Prepared:** 25 October 2017

#### Issue:

For Council to receive the draft Strategic Community Plan and advertise it for public comment, prior to formal adoption.

## **Body/Background:**

In accordance with the Local Government Act 1995, all Local Governments are required to plan for the future of their district. The Strategic Community Plan is Council's principal strategy and planning document that links community aspirations with the Council's vision and long term strategy. The Strategic Community Plan forms the basis of the Integrated Planning and Reporting Framework and provides the foundation to develop other strategic documents.

The Shire of Katanning Strategic Community Plan was first adopted by Council at the Ordinary Meeting held on 27 February 2013, Resolution No. OC22/14.

The Shire of Katanning has undertaken a major review of the Strategic Community Plan. A variety of public participation processes were undertaken and the outcomes of that process have informed the Draft Strategic Community Plan.

## Officer's Comment:

Community engagement was central to the major strategic review process. A key purpose of the major strategic review was to reengage with the community to determine the Shire's vision, outcomes and priorities for the following ten year period.

The community vision, values, aspirations and priorities will inform the development of other strategic documents and plans, targeted strategies, resourcing requirements and the levels of service required to achieve the community vision.

To be successful in reaching the Integrated Planning and Reporting Advisory Standard, community engagement must involve at least 500 or 10% of community members (whichever is fewer) and be conducted through at least two documented mechanisms. The Shire utilized 6 mechanisms of engagement to consult with 1964 people. Demographic participation results were monitored and reviewed throughout the period, representation across all sectors of the community was successful.

It is proposed that the draft Strategic Community Plan will be advertised in the newspaper and on social media for public comment over a two week period. Copies of the draft document will also be made available through the Shire's website, at the Library, Katanning

Leisure Centre and Shire Administration. The community will be able to provide feedback through written submission.

Once the advertised public comment period has concluded, the Strategic Community Plan will be brought back to Council for adoption along with the revised Corporate Business Plan.

## **Statutory Environment:**

The requirements for preparation, consideration, consultation and advertising of a Strategic Community Plan are detailed in the Local Government Act 1995.

Local Government Act 1995, section 5.56. Planning for the future

- (1) A local government is to plan for the future of the district.
- (2) A local government is to ensure that plans made under subsection (1) are in accordance with any regulations made about planning for the future of the district.

Local Government (Administration) Regulations 1996, Regulation 19C. Strategic community plans, requirements for (Act s. 5.56)

- (1) A local government is to ensure that a strategic community plan is made for its district in accordance with this regulation in respect of each financial year after the financial year ending 30 June 2013.
- (2) A strategic community plan for a district is to cover the period specified in the plan, which is to be at least 10 financial years.
- (3) A strategic community plan for a district is to set out the vision, aspirations and objectives of the community in the district.
- (4) A local government is to review the current strategic community plan for its district at least once every 4 years.
- (5) In making or reviewing a strategic community plan, a local government is to have regard to —
- (a) the capacity of its current resources and the anticipated capacity of its future resources; and
- (b) strategic performance indicators and the ways of measuring its strategic performance by the application of those indicators; and
- (c) demographic trends.
- (6) Subject to subregulation (9), a local government may modify its strategic community plan, including extending the period the plan is made in respect of.
- (7) A council is to consider a strategic community plan, or modifications of such a plan, submitted to it and is to determine\* whether or not to adopt the plan or the modifications.

<sup>\*</sup>Absolute majority required.

- (8) If a strategic community plan is, or modifications of a strategic community plan are, adopted by the council, the plan or modified plan applies to the district for the period specified in the plan.
- (9) A local government is to ensure that the electors and ratepayers of its district are consulted during the development of a strategic community plan and when preparing modifications of a strategic community plan.
- (10) A strategic community plan for a district is to contain a description of the involvement of the electors and ratepayers of the district in the development of the plan or the preparation of modifications of the plan.

Further guidance on the achievement of best practice standards is outlined within the Department of Local Government and Communities Integrated Planning and Reporting Framework and Advisory Standard.

## Integrated Planning and Reporting Framework

The Integrated Planning and Reporting Framework addresses the requirements to plan for the future under Section 5.56 of the Local Government Act 1995, and provides the basis for improving the practice of strategic planning in Local Government. The Framework outlines the processes and activities to achieve an integrated strategic plan.

Under the framework, three major parties are involved in the development of an integrated plan:

- The Local Government Administration;
- The Council; and
- The Community.

A successful Integrated Planning and Reporting process delivers the following outcomes:

- A Strategic Community Plan that clearly links the community's aspirations with the Council's vision and long term strategy;
- A Corporate Business Plan that integrates resourcing plans and specific Council plans with the Strategic Community Plan; and
- A clearly stated vision for the future viability of the Local Government area.

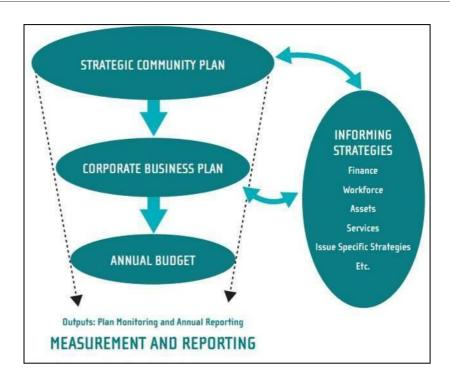


Figure1: Integrated
Planning and Reporting
Process

## Integrated Planning and Reporting Advisory Standard

The Integrated Planning and Reporting Advisory Standard complements the legislative requirements required to for plan for the future.

The Advisory Standard outlines 'Achieving', 'Intermediate' and 'Advanced' standards of Integrated Planning and Reporting performance.

_			
	Element	Regulatory requirements	Standards
	Strategic Community Plan	A Strategic Community Plan:     i. Is for a minimum 10-year timeframe.     ii. States community vision, aspirations, and objectives.     iii. Was developed or modified through engagement with the	Standard is NOT met:  If a Council has not adopted a Strategic Community Plan that meets all of the regulatory requirements.
	Achieving Standard:	Achieving Standard is met when: community, (and this is documented.)  iv. Has regard to current and future resource capacity, demographic trends and strategic performance measurement.  v. Is adopted, or modifications to it are adopted, by an absolute majority of council.  vi. is subject to a full review scheduled for 4 years from when it is adopted.	<ul> <li>A Council has adopted a Strategic Community Plan that meets all of the regulatory requirements1</li> <li>The local government has a community engagement policy or strategy</li> <li>Community engagement2 involves at least 500 or 10% of community members, whichever is fewer, and is conducted by at least 2 documented mechanisms</li> <li>A Strategic Review is undertaken every two years, alternating between a Minor Strategic Review and a Major Strategic Review</li> <li>Intermediate Standard is met when:</li> <li>The Strategic Community Plan connects most of the activities and services that are delivered by the local government with the community's vision, aspirations and objectives</li> <li>The Strategic Community Plan takes into account a range of relevant external factors, including relevant plans of State and Commonwealth agencies</li> <li>Community engagement involves more than the minimum number of community members as provided for in the Achieving Standard, is inclusive and uses more than the minimum number of documented mechanisms that apply in the Achieving Standard</li> </ul>
	Advanced Standard:		Advanced Standard is met when:     The Strategic Community Plan meets Achieving and Intermediate standards     The Strategic Community Plan connects all of the activities and services that are delivered by the local government with the community's vision, aspirations and objectives     The Strategic Community Plan demonstrates effectiveness in achieving community objectives

## **Policy Implications:**

Nil.

## **Financial Implications:**

Advertising costs for local public notice approx \$400.

**Strategic Implications:** 

Shire of Katanning Strategic Plan 2013 – 2023

**Development and Leadership** 

Governance

Officer's Recommendation/Council Motion:

MOVED: CR OWEN BOXALL SECONDED: CR DANNY MCGRATH

OC154/17 That Council receives the draft Strategic Community Plan – Katanning

2027 and advertises the plan for public comment.

Voting Requirement: Simple Majority

CARRIED: 7/0

Cr Owen Boxall spoke for the motion.

## 10.4 EXECUTIVE MANAGER, PROPERTY & ASSETS REPORTS

Cr Martin Van Koldenhoven disclosed proximity interest in item 10.4.1 as he is the owner of the adjoining land and left the room at 6:19pm.

# 10.4.1 <u>Austral Terrace Landscape Concept Design</u>

(ATTACHMENT)

File Ref: CP.DE.15

**Reporting Officer:** Andrus Budrikis, Executive Manager, Property & Assets

**Date Report Prepared:** 24 October 2017

#### Issue:

- To endorse the Austral Terrace Concept Design Report (Clive St to Albion St) prepared by REALM Studios, October 2017 Revision B for Stage 1 & 2
- To endorse the removal of the power lines from Austral Terrace from the Dome Hotel to Albion St

## Body/Background:

As part of the concept design for the New Administration Building a feasibility report was commissioned from Western Power (SF-010289 26/04/2017) for a new power supply to the building as well as options in regard to removing the power lines from Austral Terrace (see attached). The third option proposed by Western Power to remove 6 power poles from Austral Terrace to Albion St was estimated to cost \$117,000 +/- 30%. The New Administration Building cost estimates by quantity surveyors RBB indicated that the building was running over budget at the schematic design stage. Options to remove power lines from Austral Terrace were removed from the scope of works pending further funding being obtained.

In July 2017 Realm Studios were appointed to design the landscape for the New Administration Building after quotes were called by i2C Architects from a number of landscape architecture firms. In response to the need to have a unified design for Austral Terrace, and undertake the landscape works outside the new Dome Hotel, Realm Studios were further commissioned to prepare a concept design for Austral Terrace around the Dome Hotel corner to Emu Lane.

In preparing the concept plans REALM Studios consulted with the Managing Director of Dome Coffees, Nigel Oakey, as well as senior staff. The initial concept design was reviewed by Councillors at a workshop on 21/9/2017. The Executive Manager of Property & Assets further met with Nigel Oakey on 6/10/2017 to review the landscape proposals and clarify issues around fire services for the Dome Hotel. REALM Studios revised the concept plan and have issued Revision B for approval.

At the Special Council Meeting of 29/8/2017 Council approved the Annual Budget which included the funding for the New Administration Building comprising a \$3.5m loan and funds from the Lands and Building Reserve. The drawdown from the Lands and Buildings Reserve is spread over two financial years. In total the project funding is as follows:

New Administration Building Funding	(exc GST)
Supertown interest	\$ 450,000.00
Lands and Building Reserve	\$ 2,241,329.00
External Loan	\$ 3,500,000.00
Total Project Expenditure	\$ 6,191,329.00

The revised project budget at the pre-tender stage was (exc GST):

Details	Вι	Budget Pre Tender Rev 00	
CONSULTANT FEES	\$	400,000	
CONSTRUCTION COSTS	\$	4,747,000	
SERVICES HEAD WORKS	\$	108,000	
LOOSE FURNITURE	\$	350,000	
LANDSCAPE	\$	-	
CONTINGENCIES	\$	100,000	
Project Sub-Total	\$	5,705,000	
PROJECT MANAGEMENT	\$	50,000	
ADMIN ALLOCATION	\$	120,000	
RELOCATION COSTS	\$	50,000	
POWER LINES/ E/O LANDSCAPE	\$	250,000.00	
<b>Current Project Total</b>	\$	6,175,000	

At the Special Council Meeting of 12/10/2017 Council accepted the tender from FIRM Construction to construct the New Administration & Civic Building for \$4,597,855 + GST. The tender sum was under budget.

The pre-tender estimate included a provision of \$250,000 for further landscape works on Austral Terrace including removing the over-head power lines.

At the Ordinary Council Meeting on 26/9/2017 Council approved the revised budget for the Katanning Supertown Heritage Centre Project (A Housing and Community Development Project for Community Growth) with a reduction of \$3m to return to the State Government. The revised project budget (Revision F 22/8/2017) includes provisions of \$320,000 for landscape around the Dome Hotel and a further \$60,000 for paving to Austral Terrace (South) and \$62,500 for lighting to Austral Terrace South.

#### Officer's Comment:

Following the conclusion of the tender for the New Administration Building and revision of the KSHCP budget the funds are available to both remove the power lines from Austral Terrace and complete the Austral Terrace landscape works Stages 1 & 2.

The Managing Director of Dome Coffees, Nigel Oakey, is supportive of the proposed landscape plan although he does wish to see what the paving selection will be. Nigel Oakey is hoping the landscape works around the Dome Hotel (only) will be completed by the Shire of Katanning by

the middle of December 2017. The Shire is still waiting on advice from Dome Coffees as to the extent of fire services upgrade they will be undertaking in this area and the timing of this works as it impacts any landscape works around the Dome Hotel.

The proposed budgets include provision for pavers such as the Urbanstone engineered concrete pavers. Selection of a cheaper concrete paver could save up to \$70,000. The paving selection is still to be made.

At an Administration Building PAG meeting it was noted that the location of the power poles on Austral Terrace had historical significance as Katanning was the first town with an electrical power distribution system. It was agreed that this fact should be acknowledged by including specific plaques or purpose made commemorative pavers at the current location of the power poles when they are removed.

#### **Statutory Environment:**

Local Government Act 1995

#### **Policy Implications:**

Nil.

#### **Financial Implications:**

The estimated project costs for the Austral Terrace landscape -

Stage 1: Emu Lane to end of Dome Hotel is \$360,605 + GST

Stage 2: Remainder Austral Terrace to Albion St, \$219,824 + GST

Removal of power lines to Austral Terrace – Dome Hotel to Albion Street (6 poles) (Western

Power: \$117,000

The combined total estimated cost is \$697,429 + GST.

The available project funds are:

New Administration Building project: \$250,000 + GST

KSHCP budget total of: \$442,500.

The total budget available is \$692,000 + GST. The KSHCP budget includes a \$122k contingency for the Cultural Precinct Austral Terrace component.

## Strategic Implications:

## Shire of Katanning Strategic Plan 2013 - 2023

**Facilities and Services** 

- Facilities Development

## Officer's Recommendation/Council Motion:

MOVED: CR DANNY MCGRATH SECONDED: CR OWEN BOXALL

#### OC155/17 That Council:

- 1) Endorses the Austral Terrace Concept Plans Stage 1 & 2 Revision B, October 2017 by REALM Studio, pending selection of suitable pavers;
- 2) Endorses the removal of the overhead powerlines along Austral Terrace from the Dome Hotel to Albion St as per the Western Power Feasibility Study SF-010289 Option 3; and
- 3) That suitable commemorative plaques or pavers be placed in the locations of the removed power poles as part of the paving scheme.

Voting Requirement: Simple Majority

CARRIED: 6/0

Cr Danny McGrath spoke for the motion.

Cr Martin Van Koldenhoven returned to the room at 6.20pm.

## 10.4.2 KSHCP – A Housing and Community Development Project For Community Growth Master Plan

(ATTACHMENT)

File Ref: CP.DE.13

**Reporting Officer:** Andrus Budrikis, Executive Manager, Property & Assets

**Date Report Prepared:** 26/10/2017

#### Issue:

To approve the Master Plan for the KSHCP – A Housing and Community Development Project for Community Growth prepared by Hames Sharley including the Welcome Precinct Preferred Option (KSHCP – Housing & Tourism Masterplan October 2017) (attached)

## Body/Background:

Town Planning consultants Hames Sharley have been commissioned by the Shire of Katanning to undertake a series of consultation workshops and produce a Master Plan for the KSHCP - A Housing and Community Development Project for Community Growth. The scope and brief for this work was developed by Gerald Healy & Associates, and the Executive Manager of Property & Assets, in consultation with the Project Control Group (PCG). This followed a workshop conducted by Gerald Healy with Councillors in January 2017. At this workshop Councillors agreed that the scope of the Master Plan should look at opportunities along Austral Terrace as well as the Welcome Precinct and Piesse Lake Precinct.

Council adopted the terms of reference for the Katanning SuperTowns Heritage Centre Project Advisory Group (PAG) at the 28/2/2017 Ordinary Council Meeting.

The time frame to complete the Master Plan was set at 30 June 2017 by the Shire of Katanning.

Hames Sharley conducted a series of workshops and consultation sessions including:

- 1. 26/4/2017: PCG Introductory Workshop
- 2. 27/4/2017: PAG Workshop
- 3. 9/5/2017: Council Workshop
- 4. 26/5/2017: Focus Groups (4 x Workshops)
- 5. 27/5/2017: Drop-in (Daily Grind) and Focus Group #5 Workshop
- 6. 8/6/2017: Community Presentation and Workshop
- 7. 9/6/2017: PCG
- 8. 9/6/2017: PAG Workshop
- 27/6/2017: PCG/ PAG and Council Workshop (Presentation of draft Master Plan) (3 sessions)

The Master Plan covers the following precincts:

- a) Welcome Precinct
- b) Austral Terrace Precinct
- c) Piesse Lake Precinct

### Officer's Comment:

This Master Plan was presented to the PAG and then Council on 27/6/2017 at two separate workshops.

Following the change of the State Government the new Minister for Primary Industries and Regional Development requested that the Shire of Katanning review the project budget with a view to returning \$3m in funds to the State.

A review of the budget was undertaken and Council approved the revised budget at the OC 26/9/2017.

Further consultation and exploration by Council members of the Welcome Precinct and All Ages Playground lead to the production of two options for the Welcome Precinct. Both these options were variants on one of the strategies developed during the work shop phase of the master plan process.

The Master Plan, with the two Welcome Precinct Options A & B, was presented to Council at the Council Forum held on 12/9/2017. The Masterplan with the two options was presented for adoption to Council at the OC 26/9/2017. Council resolved that:

OC134/17 That Council holds a public meeting to seek the views of the community on the Hames Sharley Masterplan for the Welcome Precinct, Austral Terrace Precinct and Piesse Lake Precinct including Welcome Precinct Options A & B.

A public meeting was held on Monday 16/10/2017 in the Town Hall. The meeting was widely publicised and well attended by approximately 80 people. Following the meeting Hames Sharley re-drafted the Welcome Precinct plan based on Option A. This preferred option is now included in the Master Plan document attached for adoption (KSHCP – Housing & Tourism Masterplan October 2017).

#### **Statutory Environment:**

Local Government Act 1995

#### **Policy Implications:**

Nil.

#### **Financial Implications:**

The project is funded by the Royalty for Regions Growing Our South Program (\$12.72m), Lotterywest (\$2m) and the Shire of Katanning (\$0.63m).

## Strategic Implications:

Shire of Katanning Strategic Plan 2013 – 2023

Facilities & Service

Facilities Development

#### Officer's Recommendation/Council Motion:

MOVED: CR OWEN BOXALL SECONDED: CR ERNIE MENGHINI

OC156/17 That Council Approves the Masterplan produced by Hames Sharley for the Welcome Precinct, Austral Terrace and Piesse Lake Precincts titled "KSHCP"

Housing & Tourism Masterplan October 2017".

**Voting Requirement:** Simple Majority

CARRIED: 7/0

Cr Martin Van Koldenhoven disclosed proximity interest in Item 10.5.1 as he is the owner for the adjoining land and left the room at 6:21pm.

Cr Liz Guidera disclosed interest affecting impartiality as she is a volunteer chair of KDFCA.

#### 10.5 CHIEF EXECUTIVE OFFICER'S REPORTS

## 10.5.1 Old Katanning Hotel – License to Occupy

(ATTACHMENT)

File Ref: CP.DE.8

**Reporting Officer:** Julian Murphy, Chief Executive Officer

**Date Report Prepared:** 25 October 2017

#### Issue:

To consider the proposal for the Katanning and Districts Family and Community Association (KDFaCA) to occupy office facilities at the Old Katanning Hotel.

#### **Body/Background:**

The Shire of Katanning has refurbished the Old Katanning Hotel in Austral Terrace, as part of plans for the site to be used as offices to promote business and economic development in Katanning.

The two story building has office/retail spaces on the ground floor with common areas including a kitchen and toilet facilities. The first floor is similar to the ground floor and is suitable for use as offices. The building is listed on the Shire of Katanning Municipal Inventory of heritage places.

The adjoining site is also owned by the Shire and is set aside for the development of a new administration and civic building for the Shire of Katanning.

The Katanning Regional Business Association (KRBA) currently leases the reception/office space from Council to accommodate their office and business development officer.

The Katanning and Districts Family and Community Association is seeking to occupy the remaining two ground floor office spaces to deliver Community Resource Centre (CRC) services from the building.

Community Resource Centres are contracted by the Department of Primary Industries and Regional Development (DPIRD) to provide access to government and community services and information, and undertake community, business and economic development activities.

#### Officer's Comment:

The Katanning and Districts Family and Community Association will complement the Katanning Regional Business Association as tenants in the building as they are both focused on delivery business and economic development initiatives for the community.

## **Statutory Environment:**

Local Government Act 1995

## **Policy Implications:**

Nil.

## **Financial Implications:**

Income from rental of office space at the Old Katanning Hotel

## **Strategic Implications:**

## Shire of Katanning Strategic Plan 2013 – 2023 Development and Leadership

• Economic Development

## Officer's Recommendation/Council Motion:

MOVED: CR DANNY MCGRATH SECONDED: CR OWEN BOXALL

## OC157/17 That Council:

- 1) Agrees to lease the untenanted office space on the ground floor of the Old Katanning Hotel to the Katanning and Districts Family and Community Association; and
- 2) Authorises the Chief Executive Officer to negotiate a License to Occupy with the Katanning and Districts Family and Community Association for the next two years.

Voting Requirement: Simple Majority

CARRIED: 6/0

Cr Danny McGrath spoke for the motion.

Cr Martin Van Koldenhoven returned to the room at 6:22pm.

### 10.5.2 <u>Council 2018 Meeting Dates</u>

(ATTACHMENT)

File Ref: GV.CM.1

**Reporting Officer:** Julian Murphy, Chief Executive Officer

**Date Report Prepared:** 26 October 2017

#### Issue:

To confirm the dates for Ordinary Council Meetings for the 2018 calendar year.

## Body/Background:

At its Ordinary Meeting held on 28 October 2015 Council resolved to hold ordinary meetings on the fourth Tuesday of each month except January. Council is required to give notice of its meeting dates at least once each year.

#### Officer's Comment:

The Council meeting ordinarily scheduled for the fourth Tuesday in December 2018 will clash with Christmas. It is recommended that Council holds its meeting in December a week earlier to avoid the conflict with the public holiday period.

The following meeting dates are proposed for the coming year:

Tuesday 27 February 2018 Tuesday 27 March 2018 Tuesday 24 April 2018 Tuesday 22 May 2018 26 June 2018 Tuesday Tuesday 24 July 2018 Tuesday 28 August 2018 25 September 2018 Tuesday Tuesday 23 October 2018 27 November 2018 Tuesday

Tuesday 18 December 2018 (instead of Tuesday 25 December)

## **Statutory Environment:**

Local Government Act 1995, section 5.3(2) Ordinary and special council meetings - Ordinary meetings are to be held not more than 3 months apart.

Local Government (Administration) Regulations, Regulation 12(1) Meetings, public notice of - At least once each year a local government is to give local public notice of the dates on which and the time and place at which the ordinary council meetings.

#### **Policy Implications:**

There are no policy implications in relation to this matter.

## **Financial Implications:**

There are no direct financial implications in relation to this matter.

## **Strategic Implications:**

## Shire of Katanning Strategic Plan 2013 - 2023

Development and Leadership

Governance

## Officer's Recommendation/Council Motion:

MOVED: CR ALEP MYDIE SECONDED: CR OWEN BOXALL

## OC158/17 That Council:

1) Holds Ordinary Meetings of Council commencing at 6.00pm in the Council Chambers, Austral Terrace, Katanning on the following dates for the coming year:

**Tuesday 27 February 2018** 

Tuesday 27 March 2018

Tuesday 24 April 2018

Tuesday 22 May 2018

Tuesday 26 June 2018

Tuesday 24 July 2018

**Tuesday 28 August 2018** 

**Tuesday 25 September 2018** 

**Tuesday 23 October 2018** 

**Tuesday 27 November 2018** 

**Tuesday 18 December 2018** 

2) Gives public notice of the Ordinary Meeting dates, time and place in accordance with Local Government (Administration) Regulations.

Voting Requirement: Simple Majority

CARRIED: 7/0

Cr Owen Boxall spoke for the motion.

## 10.6 ADVISORY COMMITTEE MEETING

Nil.

11. ELECTED MEMBERS MOTION OF WHICH PREVIOUS NOTICE HAS BEEN GIVEN

Nil.

12. NEW BUSINESS OF AN URGENT NATURE INTRODUCED BY DECISION OF MEETING

Nil.

## 13. CONFIDENTIAL ITEM

Nil.

## 14. CLOSURE OF MEETING

The Presiding Member declared the meeting closed at 6:23pm